

MUNICIPAL CLIMATE CHANGE ADAPTATION PLAN

January 8, 2013



Prepared By:



Table of Contents

1. Clare's Responsibility	1
Climate Change in a Changing World	1
Accepting the Challenge, Managing the Risks	2
2. Clare's Climate Change Adaptation Vision	3
Vision Statement	3
Governance	4
3. Project Framework	5
Continuing Action	5
Project Methodology	6
Project Team	6
Municipal Assets & Climate Change Events Identification	6
Climate Change Risks and Impacts Assessment	7
Adaptation Planning: Prioritized Actions	7
4. Climate Change and Clare	8
Actual and Anticipated Climate Change Issues	8
Sea Level Rise	8
Storm Events	9
Storm Surge	10
Erosion	10
Flooding	11
Changing Temperatures	12
5. Sector Review	13
Overview	13
Municipal Infrastructure	14
Transportation and Mobility	16
Buildings & Dwellings	18
Agri-food and Industry (Economy)	20
Cultural & Historical Resources	22
Ecosystems & Parks	24
Health Services	26
Emergency Services	28





6. Implementation	30
Action to Policy: Policy to Action	30
References	31
Municipal Assets & Climate Change Identification Map	Appendix A
Sea Level Rise Impact Map	Appendix B
Service Nova Scotia & Municipal Relations Risk Assessment Table	Appendix C





1. Clare's Responsibility

"Because of the complexity of the problem, environmental skepticism was once tenable. No longer. It is time to flip from skepticism to activism."

- Michael Shermer

Climate Change in a Changing World

Observational evidence dating back to the 1950s, coupled with modern empirical research, is demonstrating a radical change in climatic extremes across the globe. Most notably, global temperatures are rising and reaching all-time highs. Caused by both natural processes and human activities, global warming is resulting in the increased frequency and severity of global weather-related events. Sea levels are rising, ocean currents are shifting, and regional precipitation events are becoming increasingly drastic and unpredictable. These rapid and volatile climatic changes are likely the cause of many of today's natural disasters, such as severe drought and extreme storms.

The potential impacts of climate change are far-reaching for both humans and our natural environments. Humans are becoming more exposed and vulnerable to climate change as our economies, infrastructure, social services, and health care are impacted by the threat and reality of natural disasters. Additionally, climate change is affecting our natural landscapes and wildlife that inhabit them.^{III}

In Atlantic Canada, we are beginning to see the real effects of climate change. Atlantic Canada's natural coastal landscape and ocean-side communities are becoming increasingly vulnerable and impacted by the effects of sea level rise, storm surge, and coastal erosion and flooding. Coastal risks are real, and their impacts are potentially severe.

Specifically, Nova Scotia's coastal areas are home to approximately 70% of the province's population. Furthermore, a majority of Nova Scotia's infrastructure and industry is located in coastal communities. According to *Nova Scotia's Climate Change Action Plan*, Nova Scotia can expect to see warmer average temperatures, higher sea levels, more extreme rainfalls, and more frequent and extreme storms. Higher ocean water temperatures may impact the biodiversity of Nova Scotia's marine animals and resources, landscapes may be damaged, and several native plant and wildlife species may not be able to survive the new climatic conditions. On the human scale, Nova Scotia's very old and very young may become vulnerable to the health effects of air pollution and heat waves, and local economies and buildings may become threatened by extreme climactic shifts. The threat of natural disaster and extreme weather events poses significant risk to all Nova Scotians.

Climate change is a reality of our time and place. The winds of change are around us; how we, as members of the global community, decide to respond to these changes is up to us.





Accepting the Challenge, Managing the Risks

In first realizing how we, as individuals and communities, are contributors to the causes of climate change, community leaders must then take on the challenging role of trying to understand how to adapt to the effects of climate change.

'Adaptation Planning' has become an through important method which municipalities can identify current and potential climate change impacts establish a set of directives aimed to decrease the potential effects resulting from climate change. Actions taken today may significantly influence how municipalities and their residents are able to respond and adjust to actual or anticipated climate change issues. Through adaptation planning, municipalities may begin to explore progressive and innovative planning policies and procedures that can help them guide the future decisionmaking processes.

The Municipality of Clare – through the direction of Service Nova Scotia and Municipal Relations (SNSMR) - has identified a need to respond to climate change. Since 2005, The Municipality of Clare has been working on a 'Municipal Energy Concept'" aimed to develop and promote the innovative use of renewable green energy solutions.

Adaptation – Adjustment in natural or human systems in response to actual or expected climatic stimuli or their effects which moderates harm or exploits beneficial opportunities. Various types of adaptation can be distinguished, including anticipatory, autonomous and planned adaptation.

Anticipatory Adaptation – Adaptation that takes place before impacts of climate change are observed (also referred to as *proactive adaptation*).

Autonomous Adaptation – Adaptation that does not constitute a conscious response to climate stimuli but is triggered by ecological changes in natural systems and by markets or welfare changes in human systems (also referred to as *spontaneous adaptation*).

Planned Adaptation – Adaptation that is the result of a deliberate policy decision, based on an awareness that conditions have changed or are about to change and that action is required to return to, maintain, or achieve a desired state.

Source: Adapting to Climate Change in Ontario, 2009

In furtherance of accepting the challenge and commitment to reduce to the potential impacts of climate change, the Municipality of Clare has prepared this Climate Change Action Plan in an effort to identify priority adaptation impacts and actions for the Municipality. Through adaptation planning, Clare is now in a position to prepare for an uncertain climatic future.

Clare's continued commitment to climate change issues will likely lead to a more resilient, safe, and prosperous municipal environment – both physical and natural - for many years to come.





2. Clare's Climate Change Adaptation Vision

"The problems of the world cannot possibly be solved by skeptics or cynics whose horizons are limited by the obvious realities. We need men who can dream of things that never were."

- John F. Kennedy

Vision Statement

The Municipality of Clare shall accept vulnerability and prepare for the uncertainty of climate change through a commitment to plan for a safer, responsive, and more sustainable municipality that respects change to the natural and built environment.

La Municipalité de Clare accepte la vulnérabilité et se préparer pour l'incertitude du changement climatique par le biais d'un engagement au plan pour une municipalité plus sûre, souple et plus durable qui respecte le changement concerne l'environnement naturel et bâti.

Through adaptive planning and preparation, the Municipality of Clare will continually strive to become a more sustainable and resilient community to the effects of climate change. In accepting that climate change is everyone's concern, Clare will foster a mentality that promotes a Municipal-wide responsibility for adaptation and mitigation strategies. Clare will be proactive in the implementation of adaptive policy and will strive to become a leader in sustainable planning practices.

Furthermore, Clare understands that its assets and values extend beyond the physical environment. When considering both the causes and effects of climate change, Clare will approach adaptation planning from a variety of Municipal perspectives, including, but not limited to, the social, economic, environmental and political domains.

ADAPTATION APPROACHES

Preserve and enhance lands for natural resource and habitat values (e.g., the preservation of land surrounding wetlands and beaches to allow for their inland migration as the seas rise).

Avoid developing in areas considered at moderate to high risk to a hazard. Avoidance measures are typically limited in application to future development or redevelopment (e.g., setbacks, zoning that aligns land use with flood risk).

Protect areas considered at moderate to high risk to a hazard from development. Avoidance measures are typically limited in application to future development or redevelopment.

Accommodate climate change effects by adapting land-based structures and activities to tolerate an impact (e.g. warning and evacuation protocols, rolling easements).

Managed Retreat is defined as any strategic decision to withdraw, relocate or abandon private or public assets that are at risk of being impacted by coastal hazards.

The Municipal Climate Change Action Plan Assistant – Learning From Others



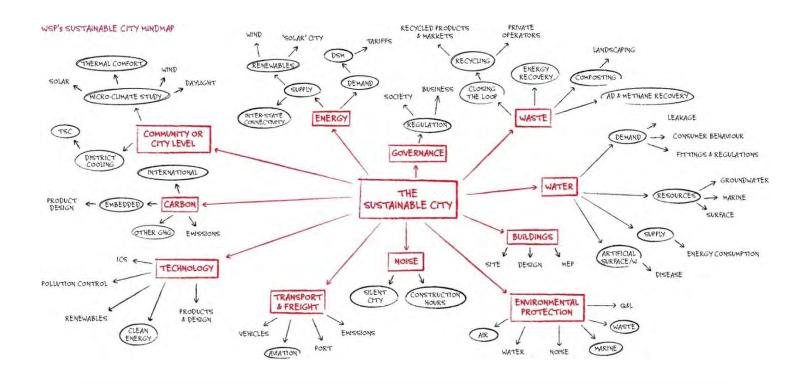


Governance

There are many elements that influence the adaptivness and responsiveness of a sustainable community. In recognizing that there is a need to balance resource management, infrastructure development and upkeep, and personal understanding of individual environmental impacts, Municipalities must take an active role in developing adaptive and preventative climate change policies.

The importance of Municipal governance and leadership in this regard is essential. The Municipality of Clare needs to consider regulatory action and policy intervention in order to best prepare for the effects of climate change. This Plan shall, therefore, act as a framework decision-making tool that will help prioritize actions and facilitate future policy implementation.

The illustration below represents a visual framework when considering what municipal assets and systems need to be measured when planning for sustainable communities:







3. Project Framework

"One thing we do know about the threat of climate change is that the cost of adjustment only grows the longer it's left unaddressed."

- Jay Weatherill

Continuing Action

Since 2005 Clare has been committed to climate change action planning. Research and visioning exercises began with the establishment of the *Clare Energy Concept* from which the Municipality prepared an energy audit identifying municipal energy consumption and greenhouse gas (GHG) emission levels. To this day, the *Clare Energy Concept* initiative continues to focus on energy reduction efforts through mitigation strategies and the introduction of green energy resources.

In 2009, the Municipality of Clare embarked on a process to produce their first *Municipal Planning Strategy*, while simultaneously creating an *Integrated Community Sustainability Plan*. Completed in 2011, this community-based plan has particular focus on environmental and cultural protection. The MPS/ICSP provides policy direction for climate change adaptation and mitigation initiatives.

The Climate Change Adaptation Plan represents an effort to incorporate the policies set forth in the MPS/ICSP in order to implement Municipal actions that are specifically designed to reduce and minimize the potentially harmful consequences of climate change. Conversely, the adaptive actions set forth in this Plan are also designed to take advantage of potential opportunities that may result from climate change.



- Municipal Energy Audit
- Identifies carbon emissions and energy consumption
- Municipal Planning Strategy
- Land Use Bylaw
- Community-based planning process
- Identifies hazards and affected areas
 Continued exercise through the
- Considers ecological, social and economic municipal resources
- Identifies priorities for adaptive actions
- Continued exercise through the Sustainability Coordinator's office
- Sets out strategies to reduce emissions





Project Methodology

Project work was organized into the following phases as recommended by SNSMR:

- 1. Establishment of a Project Team
- 2. Municipal Assets & Climate Change Events Identification
- 3. Change Risks Impacts Assessment
- 4. Climate Change Action and Adaptation Planning

1. Project Team

As per SNSMR requirements, a Climate Change Adaptation Committee (CCAC) was formed in order to guide the development and implementation of the project deliverables. Clare's Planning Advisory Committee (PAC), whose membership consists of Municipal staff members, community volunteers, emergency services officials, and engaged citizens, functioned as the CCAC. The CCAC's responsibility was to provide expertise and historical knowledge on local climate change issues and hazards, as well as to provide adaptation strategies for future policy implementation. Additionally, the Planning Team from GENIVAR Inc. added professional expertise in helping to identify actual and anticipated climate change issues in order to help develop a set of adaptation action priorities.

The Adaptation Committee represented a cross-departmental, community-minded team, all of whom were responsible for fulfilling SNSMR project requirements. The project analysis and teamwork used to produce this final document is represented through a shared vision to plan for the Municipality's safer, more environmentally sustainable future.

2. Municipal Assets & Climate Change Events Identification

Local knowledge, coupled with historic environmental data, helped identify six key climate change events that have and are anticipated to continue impacting the Municipality of Clare:

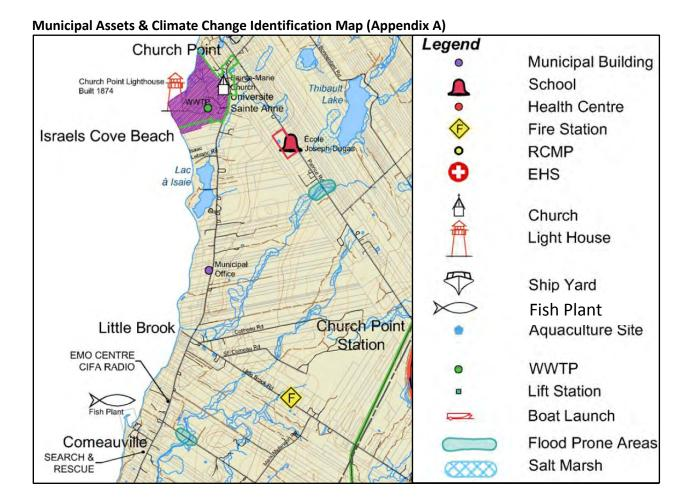
Sea Level Rise Erosion Flooding Storm Surge Storm Events Extreme Temperatures

These events were assessed in terms of their level of threat against local assets, and then mapped on a Municipal scale. The Project Team then set out to locate and map various municipal assets based on their ecological, economic, and social importance. Organized into eight different categories (or 'Sectors', as identified in the graphic below), these Municipal Assets were then mapped and overlaid with climate change events to see where the effects of climate change may be most drastically felt.

Municipal Infrastructure	Cultural and Historical Resources
Transportation and Mobility	Ecosystems and Parks
Buildings & Dwellings	Health Services
Agiculture and Industry (Economy)	Emergency Services







3. Climate Change Risks and Impacts Assessment

Within each identified Municipal Sector, the Project Team identified and assessed actual and anticipated climate change impacts. Each impact was given a 'risk rating' of either 'High', 'Medium', or 'Low', intended to guide the development of prioritized actions. This was generally a descriptive process based on qualitative understanding of each asset's significance to the Municipality and based on case study research across Canada.

4. Adaptation Planning: Prioritizing Actions

Taking local knowledge, combined with an understanding of existing and theorized best practices, the Project Team developed a set Climate Change Action Strategies for each Municipal Asset category. The proposed actions are either supported by existing MPS policy, proposed new policies, or recommended actions for future investigations or study.

The intent was to create a set of actions that may influence actual policy and bylaw change. In addition, these actions have been ranked on a either a 'Short Term, 'Medium Term', or 'Long Term' basis. The priority level is intended to determine the immediacy of latency of potential policy action.





4. Climate Change and Clare

Actual and Anticipated Climate Change Issues

<u>Sea Level Rise</u> – According to recent reports, the present rates of sea level rise in Nova Scotia are higher than the global mean. It is anticipated that Nova Scotia will see a total sea level rise of 70 to 140 cm over the next century.

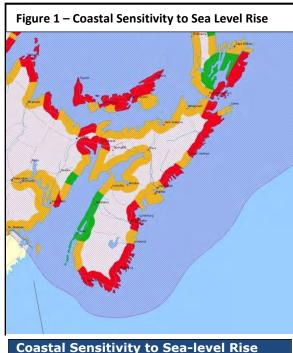
Figure 1 depicts the sensitivity of Nova Scotia's coastline to the anticipated sea level rises. VIII As is shown in yellow, the Municipality of Clare is expected to experience moderate to high coastal sensitivity. Sensitivity here means the degree to which a coastline may experience physical changes as a result of sea level rise.

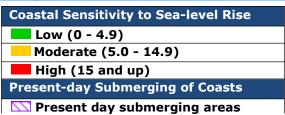
Anticipated sea level rise is determined by a number of factors: global temperatures, tides, subsidence, and storm surge. Therefore, in order to assess and map the potential impacts resulting from sea level rise, historical and projected data must be coupled to develop a sequence of sea level rise scenarios.

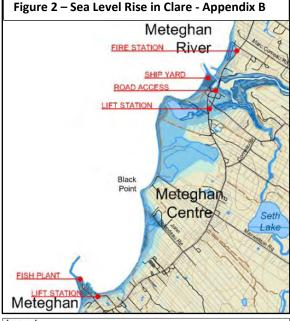
Figure 2 depicts possible sea level rise scenarios along Clare's coastline. This high-level assessment layers four possible sea level rise scenarios over topographical data to show areas vulnerable to anticipated sea levels. The severity of sea level rise is denoted by the shades of blue over inland areas. (Refer to **Appendix B** for complete Sea Level Rise map)

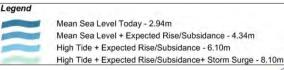
(Note that elevation data is derived from 1:10,000 Provincial topographical mapping, and, therefore, several assumptions have been made to accommodate the generality of the elevation data. It is recommended that more detailed topographic mapping be carried out along Clare's coastline to capture more accurate contour/elevation data.)

As is more clearly shown in Appendix B, as well as in *Figure 2*, Clare is particularly vulnerable to the effects of sea level rise in low-lying areas such as beaches, estuaries, and wetlands. Many of Clare's historical, cultural and ecological assets are located in these











areas as well, which may be damaged or lost as a result of rising sea levels. Similarly, a number of Clare's Municipal infrastructures, roads, and industries are located along the coast in areas possible affected by sea level rise.

Sea level rise will likely result in more severe coastal impacts from other climate change threats as well. Threats include storm surge, coastline erosion, flooding, and beach migration. Regardless of the severity of sea level rise over the next one hundred years, Clare is likely to see impacts on a number of coastal assets.

Storm Events – Atlantic Canada is primarily affected by two main types of severe storm events: the tropical cyclone (hurricanes) and the extra-tropical cyclone (Nor'easters). As a result of increasing tropical sea surface temperatures, Atlantic Canada is likely to experience more storm events with larger peak wind speeds and heavier precipitation levels. ix

Over the next century, data projections suggest that the Clare region is expecting to see more hot days, more precipitation, and an increase in the intensity of precipitation events.* Both coastal and inland areas are susceptible to the threat of storm events, and recent events such as Hurricane Juan (2003) and Tropical Storm Sandy (2012) demonstrate the immediate and long term impacts.

Whether expected or unexpected, high winds, high waves, heavy rains and heavy snows, may have detrimental impacts on short and long-term well-being of Clare's populations and Municipal assets. Severe storms may have serious ecological, physical and economic impacts for many of Clare's municipal assets such as, but not limited to, infrastructure, buildings, environmental resources and health care services.



Tropical Storm Sandy, Roland Saumon (2012)



Hurricane Juan, 2003

This image, taken from a NASA satellite, shows Hurricane Juan approaching Nova Scotia from the South-Atlantic. The southern tip of Nova Scotia can be seen in the upper portion of this photo.

Source: http://visibleearth.nasa.gov/view.php?id=68664

The Winds of Change

Analysis of model simulations suggest that for each 1°C increase in tropical sea surface temperatures, hurricane surface wind speeds will increase by 1 to 8% and core rainfall rates by 6 to 18%.

Source: Weather and Climate Extremes in a Changing Climate, 2008.





Storm Surge – Coupled with the reality of rising sealevels and the frequency of coastal storm events, Clare's coastal areas are becoming increasingly vulnerable to storm surge. And, as global temperatures continue to rise, the frequency of these events is also likely to increase.

Defined as an abnormal rise in water levels along the coast, storm surge events pose a high safety risk to coastal roads, buildings, and ecosystems. Severe events can cause damage to municipal infrastructures, threaten human lives, and cause harm natural coastal environments.

Erosion – Coastal erosion is often the result of severe storm surges whereby large waves, driven by high winds and low pressure systems, pile onshore. The negative biophysical effects include land instability, changes to natural landscapes and ecosystems, and salt water seepage into freshwater aquifers. Coastal erosion may also lead to individual or municipal property damage to buildings or infrastructure.

There are already several areas along Clare's coastline that are experiencing signs of damaging erosion. Several unconsolidated cliffs are experiencing accelerated erosion, and, as a result, new beach formations are being created.

The Municipality of Clare has proactively prepared a Coastal Sensitive Areas Map (CSA) as part of the MPS and ICSP implementation process. Figure 3 illustrates an excerpt from the CSA Map which identifies areas of elevated erosion risk. Criteria involved in determining areas of elevated erosion risk included: lack of bedrock outcropping; Tilly glacial sediment meeting shore at slop; wave surge; and, vegetation removal, amongst other criteria. Coupled with the threat of anticipated climate change hazards, coastal erosion sensitivity is likely to increase.

Erosion is also a risk to non-coastal lands. Heavy precipitation events may lead to

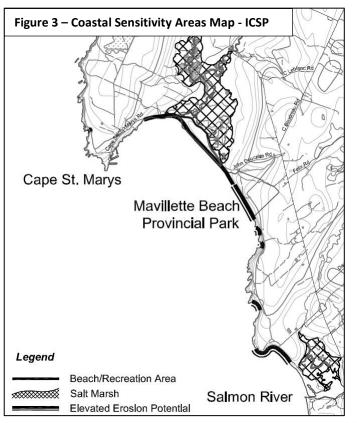
Storm Surge: the difference between the observed water level and the predicted astronomical tide

Storm Surge Return Period: the average time between occurrences of an event exceeding a giving level

Source: The Municipal Climate Change Action Plan Assistant – Learning From Others



http://www.farmzone.com/news/storm watch stories3&st ormfile=maritimes brace for more sto 041011?ref=ccbox news topstories







flooding, thus causing erosion to lands adjacent rivers, lakes and wetlands. There are six identified watersheds influencing Clare, and erosion impacting one area of a watershed could cause serious damages to natural ecosystems and wildlife in an adjacent watershed system.

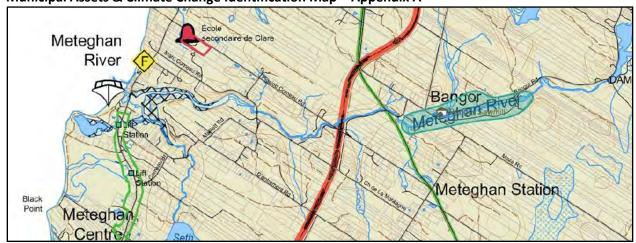
<u>Flooding</u> – Flooding is a common occurrence in Clare, both in coastal areas as well as inland. Flooding can cause road washouts, required emergency response evacuation, and damage to physical and ecological landscapes.



Chemin À Moise in Bangor, for example, was closed on November 10th, 2010 and homes on the point were evacuated. Later that same week, Dick Thériault Road, in Belliveau Cove was closed on November 16th, 2010 due to flooding. In Little Brook, residents have inquired regarding an ongoing dangerous road situation on Highway 1, where a large amount of water always pools on a specific section of the road causing hydroplaning.^{xii}

Bangor has also seen flooding in the past, near the Bangor Saw Mill. Reference to the Municipal Assets & Climate Change Identification Map in **Appendix A** demonstrates where flood prone areas have been witnesses in the past, and where they are likely to occur again in the future. Not including coastal areas susceptible to flooding as a result of sea level rise, historical evidence and the CCAC we able to identify nine areas prone to flooding, all of which have direct impacts on municipal roads or other assets. The image below represents an excerpt of this Map showing the area along the Meteghan River susceptible to flooding:









<u>Changing Temperatures</u> – Average annual temperatures are expected to rise. Rising temperatures can have severe impacts on both humans and ecological systems. For example, extreme heat can threaten the lives of the elderly and very young populations. Stroke, exhaustion or dehydration can become very real threats if services and infrastructures are not prepared to respond to emergency situations. Moreover, increased temperatures can facilitate the spread of mosquito and tick-borne diseases as invasive pest populations thrive in warmer climates.

Warmer temperatures also directly influence precipitation patterns causing more severe and unpredictable weather patterns. Droughts can threaten livestock and agricultural industries, while severe storms can threaten lives and damage ecosystems.

According to recent data projections, the Clare region is expected to see annual average temperatures rise to 11.0°C by 2080, up approximately 2.5°C from today's average. By 2080 the Clare region is also likely to experience increased precipitation levels (mm) especially in the winter and spring months when freeze-thaw cycles are most likely to impact roads and other infrastructures. The Table below presents predicted average temperatures (°C) and annual precipitation levels (mm) in the Municipality over the next 60 years:

Parameter	1980s	2020)s	2050)s	2080	Os
	Value	Value	SD	Value	SD	Value	SD
Temperature - Annual	7.3	8.5	0.4	9.7	0.6	11.0	1.0
Winter	-2.6	-1.4	0.6	0.1	0.8	1.5	1.1
Spring	5.4	6.5	0.4	7.6	0.7	8.8	1.1
Summer	17.2	18.3	0.4	19.5	0.7	20.7	1.0
Autumn	9.2	10.4	0.4	11.5	0.6	12.8	0.9
Precipitation - Annual	1291.9	1327.4	31.7	1338.4	36.8	1378.1	48.0
Winter	367.4	385.3	14.6	394.5	18.8	416.0	24.1
Spring	313.9	324.3	13.3	329.0	17.8	341.9	23.4
Summer	268.6	273.2	15.9	272.3	21.1	272.7	35.0
Autumn	342.0	346.1	15.5	345.6	16.4	353.4	25.4

Source: Richards & Daigle, Scenarios and Guidance for Adaptation to Climate Change and Sea-Level Rise – NS and PEI Municipalities, 2011XIII







5. Sector Review

Overview

In order to better understand the threat of climate change, we need to recognize the interconnectivity of Clare's physical, ecological, economic and social assets. The effects of climate change on one Municipal Asset are likely to have effects on another.

For example, a severe storm event may cause flooding on a road which not only damages municipal infrastructure, buildings and ecosystems, but is may also pose as a health and safety risk for area residents; emergency response personnel may need to use an alternative route to access persons in distress should flooding become severe; and, should the flood linger, it may become difficult for Clare's economic sector's to transport goods and services.

In understanding that climate change is a legitimate reality and concern for the entire Municipality, the Municipality may then begin thinking about proactive adaptation measures through which the effects of climate change can be better managed.

The following section has been broken down into the following eight sections, each describing how climate change is anticipated to impact the associated sector:

Municipal Infrastructure – Sewers, Pumping Stations, Wells & Power

Transportation & Mobility - Roads, Bridges, Sidewalks & Community Vehicles

Buildings & Dwellings – *Private and Public Properties*

Agriculture & Industry (Economy) – Shipbuilding, Fisheries, Farming & Tourism

Cultural & Historical Resources – *Churches, Schools & Community Facilities*

Ecosystems & Parks – Beaches, Trails, Natural Environments & Landscapes

Health Services - Social, Physical & Mental Health

Emergency Services – Fire, Police & Medical Emergency Response Services

Adaptation Actions may range from anything from education programs to engineering solutions or from land use policy interventions to new studies identifying areas needing a greater understanding of the issues. What is important to consider, though, is that no action should be considered a singular solution to a problem, and no asset functions in isolation from the rest of the Municipality; rather, each action should function as a strategic tool intended to help make the entire community, as a whole, more resilient to climate change as its potential impacts.



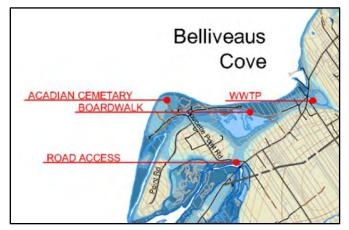


Municipal Infrastructure

"To make efficient use of community infrastructure, particularly municipal water and waste water facilities."

- Statement of Interest, Nova Scotia Municipal Government Act, Section 198

There are no central water facilities in Clare; however, Clare currently hosts three waste water treatment facilities (WWTP): Belliveaus Cove, Church Point, and Meteghan. Each of



these facilities is also supported by a number of lift or pumping stations. According to the Sea Level Rise Impact map in Appendix B, two of the three WWTP's may be impacted by sea level rise, and a number of the lift stations may also become impacted should a sea levels rise drastically.

These facilities may be damaged by salt water intrusion and flooding, causing backups and overflows. Future renovations or expansions to these facilities and services, subject to MPS Policy Env-12, should take into consideration climate change impacts and areas vulnerable to sea level rise and flooding. Measures should be taken to protect and monitor the operation of these infrastructure systems.

Other public services, such as power grids, pipelines, roads, and municipal buildings, such as fire stations and health services, also need to be considered in the context of climate change. Storm events may damage power and transmission lines, and Municipal buildings may become damaged if not properly protected to weather extreme climactic scenarios. By setting an example for the rest of the community, the Municipality of Clare should consider how best to protect its buildings from an uncertain climactic future.





Municipal Infrastructure

IMPACTS ASSESSMENT

Hazard	Potential Impacts	Risk
Sea Level Rise	Saltwater intrusion into water supplies – loss of potable drinking water	High
	(private dwellings and buildings)	
	Destruction/damage to WWTP	High
	Destruction/damage to pump/lift stations	High
	Roads and bridges may go underwater	Medium
	Loss of Municipal lands/parks	Medium
Erosion	Destruction/damage to WWTP	Medium
	Destruction/damage to pump/lift stations	Low
Flooding	Flooding may overwhelm pumping and treatment stations causing	High
	overflows and backlogs	
Storm Surge	Pump and lift stations may flood/become overwhelmed	Medium
	Temporary road and bridge cut-offs may delay repair and construction	Low
	response times	
Storm Events	Heavy rain and snow events can increase sediment loads into private	Medium
	wells	
	Severe storm events can cause blackouts and electrical failures	Medium
	Undersized culverts may cause flooded roads (increased frequency)	Low
Extreme	High temperatures and low rainfall may diminish groundwater supplies	Low
Temperatures	High temperatures can result in poor odor and taste in private water	Low
	supplies	
	High temperatures may cause anoxia or algae in private wells	Low

Action		MPS Policy Implications	Priority
1-1	Perform LiDAR mapping and modeling along the coastline to investigate more accurately	Policy Env-1, Env-2, Recommended New	Short Term
4.2	potential sea level rise impacts	Study	Charle Tarre
1-2	Identify high priority municipal buildings for structural upgrades – Eco-friendly retrofits	Recommended Study	Short Term
1-3	Introduce coastal setbacks for private water systems	Policy S-11, Env-1, Env- 2, Env-3	Medium Term
1-4	Initiate inflow and infiltration monitoring of priority sewers	Recommended Study	Medium Term
1-5	When planning for future expansions to Municipal infrastructures, no structures should be built within the sea-level rise impact areas (Appendix B)	Recommended New Policy	Long Term

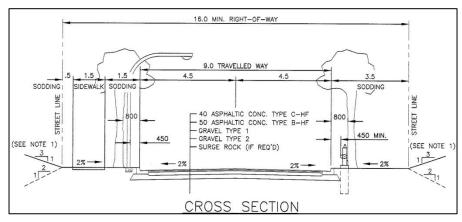




Transportation & Mobility

Given the size and geography of Clare, there are a number of road networks, many of which are not are not well serviced or safe for travelers or residents.

The Municipality has identified a need to develop and implement engineering design standards for the construction of all new public roads. Through developing proper road design standards, the Municipality can ensure that all new



Halifax Regional Municipality, Road Design Standards

roads are built according to best practices for safety as well as structurally. Properly designed roads are much more resilient to the effects of climate change; although, some climate change events are hard to avoid altogether.

As previously mentioned, flooding has impacted roads such as Chemin À Moise in Bangor and Dick Thériault Road in Belliveau Cove, which has led to home evacuations and dangerous roads for driving. Temperature is also a major factor that can affect road operation. Rapid freezing can create hazardous roads (particularly on bridges), and extreme heat can cause vehicles to overheat and tires to deteriorate.

Transport de Clare is another service that is important to the quality of life for many people in Clare. Should heating or freezing cause vehicles to stall or become inoperable, or should flooding or other climactic events prevent the service from operating, many individuals who rely on the service could become isolated and let in dangerous situations.





Transportation & Mobility

IMPACTS ASSESSMENT

Hazard	Potential Impacts	Risk
Sea Level Rise	Coastal roads may become flooded and require repairs/closures	Medium
	Coastal bridges may become flooded and require repairs/closures	Medium
	Marine Transportation – docks and piers may sink due to increased sea	Low
	levels	
Erosion	Landslides and wash-outs can destroy coastal roads	Medium
	Recreation paths and trails can wash away and/or become dangerous	Low
Flooding	Water damage shortens the life expectancy of roads and sidewalks	Medium
	The stress of water damage requires more frequent and costly repairs	Medium
	Temporary pooling on roads may cause dangerous driving conditions	Medium
	Bridges in low-lying areas may flood limiting access to essential services	Low
Storm Surge	High waves may cause damage to roads and sidewalks	Medium
	Pedestrians may be vulnerable to high waves on coastal paths and	Medium
	beaches	
	High waves may cause damage to road signs and infrastructure	Low
Storm Events	Increased frequency and severity in precipitation events may disrupt	Medium
	road traffic and service delivery (food, supplies)	
	Increased frequency and severity in precipitation events may delay	Low
	construction periods and road repairs	
	Severe storms can threaten marine transportation	Low
	Increased rain and snowfall may limit active mobility options of residents	Low
Extreme	Bridges and roads may become more susceptible to freezing and ice	Medium
Temperatures	Extreme heat can cause vehicles to overheat and tires to deteriorate	Low
	Extreme cold can cause vehicles to stall and/or malfunction	Low
	Paved areas will have a greater potential for heat island effect	Low
	Positive* - Milder winters/less cold days may reduce cold-weather	N/A
	damage to vehicles	

Action		MPS Policy Implications	Priority
2-1	Introduce Municipal Engineering Standards for private & public road design	Recommended New Policy	Short Term
2-2	Monitor and maintain the integrity of existing sea walls	Recommended New Policy	Medium Term
2-3	Investigate new sea wall or berm opportunities adjacent roads susceptible to storm surge and flooding	Recommended Study	Medium Term





Buildings & Dwellings

According to Census data, there are approximately 4,478 private dwellings in Clare Municipality; a majority of which are located along Highway 1 and in coastal communities. These homes, and other commercial or municipal buildings located in these communities, are becoming increasingly susceptible to the effects of sea level rise and storm events. Buildings located on the coast can face coastal erosion, high winds and water damage.

Clare is also seeing increased pressure from developers to build new lots in low lying coastal areas. Clare currently lacks the bylaws to prohibit such subdivisions or regulate them in a manner to fully take into account climate change and its affects.

Inland flooding has also seen the evacuation of several homes. Homes located close to watershed tributaries face the risk of physical damage from flooding or isolation due to road closures.

Clare should begin considering policies and bylaws requiring proper setbacks from areas susceptible to climate change, and the Municipality should also begin considering building design guidelines which promote higher energy-efficient standards. Municipal buildings,

Church Point Lighthouse Built 1874

Church Point Lighthouse Church Church Universite Sainte Ahne

Israels Cove Beach

Lac
à Isaie

Lac
Comeauville
Search & Rescue

including offices, schools, fire stations, and emergency response centres, amongst other Municipal buildings, should begin to set a standard for the rest of the community in this regard.



18



Buildings & Dwellings

IMPACTS ASSESSMENT

Hazard	Potential Impacts	Risk
Sea Level Rise	Salt water intrusion into private wells could damage water supplies	High
	Loss of developable land for future buildings (loss of existing property to	Medium
	tides, higher water levels)	
	Basement flooding and property damage	Medium
	Physical damage to coastal buildings	Medium
Erosion	Landslides and wash-outs can destroy coastal homes and cottages or	Medium
	other buildings; access to properties may be limited	
	Erosion adjacent lakes and rivers can damage building foundations and structural security	Medium
	Developable land may shift as a result of beach migration and erosion	Low
Flooding	Property damage and personal insurance increases	Medium
Storm Surge	Physical property damage to coastal buildings	Medium
	Salt water intrusion into private wells could contaminate/damage water	Medium
	supplies	
Storm Events	Heavy snowfalls can damage roofs, and cause flooding to older homes	Medium
	Heavy rainfall may result in flooding and property damage (dwellings,	Medium
	businesses, farms, etc)	
Extreme	Extreme heat in summer time may increase dependency on cooling	Medium
Temperatures	technologies – increased GHG emissions	
	Forest fires may impact homes and other buildings	Medium
	Warmer temperatures may increase demand for cottages – Land use	Low
	considerations (pressure to develop requires better lot standards)	
	Positive* - Passive Solar heating opportunities in winter time	N/A

Action		MPS Policy Implications	Priority
3-1	Investigate and introduce coastal setbacks and 'no-development zones' for new buildings	Policy Env-3	Short Term
3-2	Introduce setbacks from flood-prone areas	Policy Env-11	Short Term
3-3	Develop Subdivision Bylaw promoting eco- friendly ('Green') design standards	Recommended New Municipal Document	Medium Term
3-4	Identify high priority municipal buildings for structural upgrades	Recommended Study	Medium Term
3-5	Mitigation: Investigate solar design building standards for Municipal buildings and new private homes	Policy Env-6	Medium Term
3-6	Mitigation: Upgrade/retrofit Municipal buildings to achieve higher energy-efficient standards	Policy Env-5, Env-5	Long Term



Agriculture & Industry (Economy)

Of key importance for protecting future economic activity is ensuring adaptation is proactive rather than reactive. Through proactive climate change adaptation, Clare's economic producers may enjoy competitive advantages and strengthen their long-term economic stability.

Although climate change has the potential to impact every aspect of Clare's economy, there are four key agriculture and industry sectors that have been identified as being considerably vulnerable to the effects of climate change, including: Shipbuilding, Aquaculture & Fisheries, Mink Farming, and Tourism.

Coastal industries, such as shipbuilding and aquaculture, are particularly vulnerable to the effects of sea level rise and storm events. Reference to the Sea Level Rise Impacts Map in Appendix B highlights that a majority of these industries are located within the impacted areas of potential sea level rise scenarios. Furthermore, severe storm events may cause direct physical damage to these industries by way of waves and high winds.

Extreme heat and an overall climactic shift may also threaten aquaculture and mink farming operations. If not solely for heat causing livestock death by way of heat stroke and dehydration, pests and other invasive species thrive in warmer temperatures which can infiltrate farming systems infecting livestock.

In lieu of the threats posed to Clare's economy, climate change may also present several opportunities for eco-ventures and the tourism industry. In understanding that climate change is occurring, businesses should be encouraged to invest in 'green' initiatives and market Clare as a leader in eco-friendly business. Warmer and longer summers may also help Clare's tourism industry as more tourists can enjoy the outdoors and summer activities. Existing Policies supporting eco-friendly opportunities include:

Policy - EC-3: Council shall utilize the Community Energy Plan as an opportunity to market Clare as a leader in renewable energy and energy efficiency.

Policy - EC-10: Council shall work with community groups and the tourism industry to develop strategies such as active living, eco-tourism and bicycle tourism strategies.





Agriculture & Industry (Economy)

IMPACTS ASSESSMENT

Hazard	Potential Impacts	Risk
Sea Level Rise	Higher tides can pull land/industry-based toxins into the ocean	High
	Changes to tidal movements and currents may affect aquaculture	Low
	Aquaculture facilities may sink and require significant repairs to adapt	Low
Erosion	Coastal businesses may be damaged by landslides and wash-outs	Medium
	Erosion may cause sediment intrusion into marine industries	Medium
	Loss of resource land (i.e. agricultural fields)	Low
Flooding	Flooded lands can inhibit agricultural growth	Medium
	Flooded roads may cut off important transport routes for goods and	Low
	services	
Storm Surge	Severe waves may cause physical damage to coastal industries –	Medium
	Shipbuilding/Aquaculture	
	Damage to coastal plants and equipment	Medium
Storm Events	Sever rain storms may cause Mink farm runoffs to enter adjacent	High
Storm Events	ecosystems	111611
	Severe storms can damage inland farms and crops	Medium
	Damaged trees can impact forestry	Low
Extreme	Increased heat may cause drought will increase water demand and	Medium
Temperatures	irrigation infrastructure; heat waves can impact mink production (mink	
	death)	
	Increased sea temperatures may result in an increase in incidence of	Medium
	outbreaks of unwelcome marine parasites and infections	
	Invasive species compete with indigenous species for resources	Medium
	Increased sea temperatures threatens aquaculture habitats due to	Medium
	oxygen depletion	
	Positive* - rising sea temperatures increases the opportunity for new	N/A
	aquaculture stock/species	

Action		MPS Policy Implications	Priority
4-1	Develop marketing strategy for eco-tourism	Policy EC-9, EC-10	Short Term
4-2	Encourage private industries to consider climate	Recommended New	Medium Term
	change hazards and adaptation strategies	Policy	
4-3	Monitoring animal disease outbreaks through veterinary outreach activities, evolving biosecurity practices and protocols, disease	Recommended Study	Medium Term
	surveillance, and early detection.		
4-4	Mitigation: Investigate Municipal opportunities	Policy EC-1, EC-2, EC-3,	Short Term
	for sustainable energy projects	EC-4	



Cultural & Historic Resources

"The Acadian heritage of Clare links people to their historical roots. It is essential for a sustainable culture to recognize, be proud of, celebrate, teach and protect its heritage for future generations."

- Municipal Planning Strategy of Clare

The protection of Clare's cultural and historic assets is of upmost importance to the residents of Clare. Churches, schools, dams, markets, homes, schools, cemeteries, and natural parks and landscapes are scattered throughout the community, and all serve as beacons of the Acadian heritage. Given the age and locations of a number of these assets, there is a need to protect them from climate change trends.

Coastal assets are particularly vulnerable to wind and water damage arising from high tides, storms and heavy precipitation events. Inland, storms and wind can cause debris which damages buildings, and heavy precipitation or rapid freeze-thaw cycles may cause flooding damage.

In order to mitigate and prevent cultural losses or damages to cultural vestiges, it is likely that engineering or construction solutions are the best, most immediate adaptation strategies. Renovations to existing structures, the construction of protective sea walls, and other conservation methods such as protective landscaping, can offer comprehensive and proactive adaptation strategies.

Policy – C-5: Council shall work with all levels of government to identify methods to protect and conserve the environmental, historical and cultural areas of Baie Sainte-Marie.

Policy – C-6: Council shall work with all levels of government to protect and maintain historically and culturally significant sites and buildings.





Cultural & Historic Resources

IMPACTS ASSESSMENT

Hazard	Potential Impacts	Risk
Sea Level Rise	Damage, loss or changes to of culturally significant sites along the coast	High
	(Graveyard, Beaches, Churches, Trails, Parks)	
	Loss of beaches may impact tourism (Mavillette)	High
	Clam beds may be lost, displaced or contaminated	High
Erosion	Sediment contamination (i.e. clam beds)	High
	Beach migration and loss of coastal wildlife	Medium
Flooding	Sediment contamination (i.e. clam beds)	Medium
	Municipal costs are expected to rise for protective measures and repair	Medium
	Temporary loss of access to coast	Low
Storm Surge	Damage to coastal industries and cultural livelihoods	High
	University population threatened by storms	Medium
Storm Events	Temporary closures of schools, University, fishing, tourism	Medium
	Damage to physical buildings and properties as a result of high winds	Medium
	Extreme events may cause school cancellations, or cancellations of	Low
	important community events	
Extreme	Unpredictable weather patterns could impact tourism	Medium
Temperatures	Increased number of pests/insects in tourism areas	Low
	Positive* - Warmer summers could benefit tourism	N/A

Action		MPS Policy Implications	Priority
5-1	Develop an adaptation strategy for key historical	Policy C-5 & C-6	Medium Term
	and cultural properties, including costs analysis		



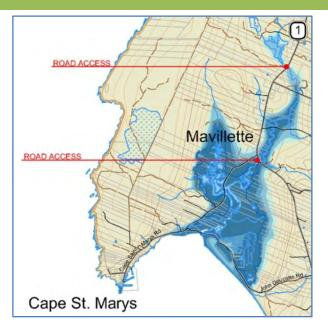




Ecosystems & Parks

Clare has a number of significant environmental systems, wildlife protection areas, and provincial beaches and parks. In considering that the entire coastline is an important cultural and ecological asset, adaptation efforts should be focused on land use policy aimed to protect natural ecosystems, beaches and parks. Coastal setbacks should be considered, as well as setbacks from environmentally sensitive areas and identified coastal sensitivity areas.

There are also two identified species at risk in the Municipality of Clare: the Sweet Pepperbush – an Atlantic Coastal Plain Plant - and the Moose. xiv Flooding, erosion, severe storms, and extreme temperatures are factors that may influence migration patterns, ecosystems, and species' lives.



Clare should also support conservation efforts and education programs that aim to protect wildlife, natural landscapes and biodiversity.





Ecosystems & Parks

IMPACTS ASSESSMENT

Hazard	Potential Impacts	Risk
Sea Level Rise	Loss of beaches	High
	Loss of wetlands and freshwater systems	High
	Loss of coastal wildlife sanctuaries	High
	Saltwater intrusion into freshwater ponds, rivers and lakes	High
Erosion	Deterioration of dunes and cliffs	Medium
	Beach Migration	Low
	Change in marine shoreline habitat	Low
Flooding	Areas that flood regularly may influence a shift in plant growth and	Low
	animal migration patterns	
		_
Storm Surge	Large waves may damage coastal habitats	Low
Storm Events	Forest destruction due to high winds, heavy snowfall, and ice storms	Low
_		
Extreme	Change in frequency severity of invasive species and pests Me	
Temperatures	Extreme heat and drought can lead to forest fires	Low
	Extreme heat and cold can threaten health of species at risk – Sweet	Low
	Pepperbush and Moose	

Action		MPS Policy Implications	Priority
6-1	Develop coastal hazard zones which designate setbacks allowing for natural coastal migration and erosion	Policy S-7,	Short Term
6-2	Protect coastal parks and trail systems by discouraging development in ecologically sensitive areas	Policy EC-9	Short Term
6-3	Develop education programs for schools and community groups demonstrating the effects of climate change on the natural landscapes, ecosystems, and wildlife	Policy EC-5	Medium term
6-4	Mitigation: Promote active transportation by developing and 'Active Transportation Plan'	Policy EC-10	Medium Term





Health Services

Clare has long recognized that it is home to an aging population that requires increased need for housing and health care support. The Municipality should be making efforts to ensure that future health care facilities, seniors' homes, and medical support services are located in areas unlikely to be impacted by climate change.

Education programs and materials should also be made available to vulnerable populations, such as seniors and people with young children. Extreme temperatures, for example, can cause heat stroke and dehydration, while invasive pests can also carry and spread harmful diseases.

Clare should also continue to encourage healthy and active lifestyles through active transportation. As a mitigation strategy, Clare should be encouraging people to get outside and become more active and think of alternative transportation options. The promotion of active transportation is a great way to raise awareness of the realities of climate change, whilst encouraging healthy and active lifestyles.





Clare Medical Centre: Source, Delmar Construction, http://delmarconstruction.ns.ca/





Health Services

IMPACTS ASSESSMENT

Hazard	Potential Impacts	Risk
Sea Level Rise	Access to Seniors' Villa may be cut off	Medium
	WWTP back-ups can cause unsanitary overflows/back-ups	Medium
	Loss of beaches and coastal trails can mitigate physical activity	Medium
	opportunities	
Erosion	Loss of coastal trails, beaches and parks	Medium
		_
Flooding	Flooding over roads can impede emergency vehicle access	Medium
	Loss of sidewalks and roads can impede pedestrian mobility	Low
Storm Surge	Severe storm surge can threaten pedestrian and vehicle safety	Medium
Storm Events	Power outages can impact the provision of health services	Medium
	Road closures limit access to necessary health services	Medium
	Weather patterns may impact the mental health of individuals	Medium
Extreme	Increased likelihood of insect & water-borne diseases	Medium
Temperatures	Heat-waves may impact vulnerable populations – elderly and young	Medium
	Degraded air quality as a result of heat and dry weather can impact	Low
	breathing	

Action		MPS Policy Implications	Priority
7-1	Develop public awareness programs educating citizens on household adaptation and mitigation strategies	Recommended New Study	Short Term
7-2	Work with community health organizations to upgrade facilities to support climate change adaptation measures (ex. Air conditioning in case of severe heat wave)	Policy S-2	Medium Term
7-3	Mitigation: Promote active transportation and healthy living	Policy S-8, S-12, Env-8	Medium term





Emergency Services

Clare currently hosts fire protection services (8 departments), an RCMP detachment in Meteghan, and an Emergency Measures Operation (EMO) plan and coordinator.

According to members of the Adaptation Committee, Clare is confident in its emergency response plan which addresses many of the issues associated climate change. The **EMO** addresses hazards, risks, and vulnerabilities, and also incorporates an emergency response and recovery plan through the coordination of various Municipal departments.



Above and below: http://www.rcmp-grc.gc.ca/ns/detach/Meteghan-eng.htm

The risks associated with climate change must be anticipated on all levels, including, but not limited to the following events:

- Animal Diseases
- Human Diseases and Pandemics
- Extreme Precipitation Events
- Landslides

- Localized and Flash Flooding
- Forest Fires
- Heat Waves & Freezing Temperatures
- Telecommunication Failure

It is the Municipality's responsibility to be proactive to climate change events, and to anticipate threats to both human life and the physical environment. The EMO plan shall be reviewed on a timely basis and with climate change events and impacts in mind.







Emergency Services

IMPACTS ASSESSMENT

Hazard	Potential Impacts	Risk
Sea Level Rise	Blocked evacuation routes	High
	No access to medical facilities	High
	Access to personal health care services may be limited	Medium
	Limited access to seniors facilities	Low
Erosion	Physical damage to medical facilities	Medium
Flooding	Flooded roads may restrict important emergency services routes	Medium
Storm Surge	Temporary road closures may delay emergency services response times	Medium
	Power failures may impact health services and visibility	Medium
Storm Events	Power failures may impact EMO response times and service effectiveness	Medium
	Transmission failures may decrease EMO response time and	Medium
	coordination efforts	
Extreme	Increased fire risks	Medium
Temperatures	Extreme heat can facilitate the spread of communicable diseases	Medium

Action		MPS Policy Implications	Priority
8-1	Conduct an annual review of the Emergency Response Plan taking into consideration climate	Recommended new policy	Short Term
	change impacts on municipal sectors	Persoy	
8-2	Improve and expand telecommunications	Recommended new	Medium Term
	infrastructure so that emergency services are	policy	
	better protected against climate change events		





6. Implementation

Action to Policy: Policy to Action

In total, 29 actions have been identified in this Action Plan, many of which are already supported by MPS Policy or are currently being executed and explored as part of the Municipal Energy Concept. Although this Plan does not represent official MPS policy, nor are any of these actions mandatory, the overall objective of this Plan is for Clare to recognize that there are many challenges to be faced, governance decisions to be made, studies to be tested, and actions to be ratified. In first recognizing that Clare is vulnerable to climate change, appropriate steps may be taken to best prepare for an uncertain future.

In order to ensure that actions and policy are being following through, we recommend that the *Municipal Climate Change Adaptation Plan* be reviewed and revisited every 5 years in conjunction with mandatory MPS review processes. Through this process, Municipal Staff, Councilors, business leaders and community members alike will have the opportunity to assess what has been done, what new challenges have arisen, and what new actions need to be considered.

The Municipality of the District of Clare will continue to be proactive in its adaptation planning, and will continually face climate change through a lens of understanding, preparedness and community partnerships.







References

_

Other Sources

Elemental Sustainability Consulting Ltd., 2011: The Municipal Climate Change Action Plan Assistant: Learning From Others.

Elemental Sustainability Consulting Ltd., 2012: Developing Climate Change Capacity at the Municipal Level in Nova Scotia Report - Appendix 3 - Mentor's Report for the Municipality of the District of Lunenburg.

*Unless otherwise identified, all photos are courtesy GENIVAR Inc.



¹ IPCC, 2012: Managing the Risks of Extreme Events and Disasters to Advance Climate Change Adaptation. A Special Report of Working Groups I and II of the Intergovernmental Panel on Climate Change.

[&]quot; Ibid.

[&]quot;Canada's Action on Climate Change, 2012: Website: http://climatechange.gc.ca/default.asp?lang=En&n=F2DB1FBE-1.

^{iv} Government of Nova Scotia, 2009: *The 2009 State of Nova Scotia's Coast Technical Report,* Nova Scotia.

^v Nova Scotia Environment, 2009: *Toward a Greener Future - Nova Scotia's Climate Change Action Plan.*

vi Lewis Engineering, 2006: Municipality of the District of Clare: Community Energy Plan Milestone No. 1 Report.

vii State of Nova Scotia's Coast Technical Report.

viii Natural Recourses Canada, "The Atlas of Canada", Online

ix IPCC.

^x W. Richards, 2011: Scenarios and Guidance for Adapting to Climate Change and Sea-Level Rise.

xi State of Nova Scotia's Coast Technical Report.

xii Municipality of the District of Clare, 2010: Planning Advisory Committee Minutes.

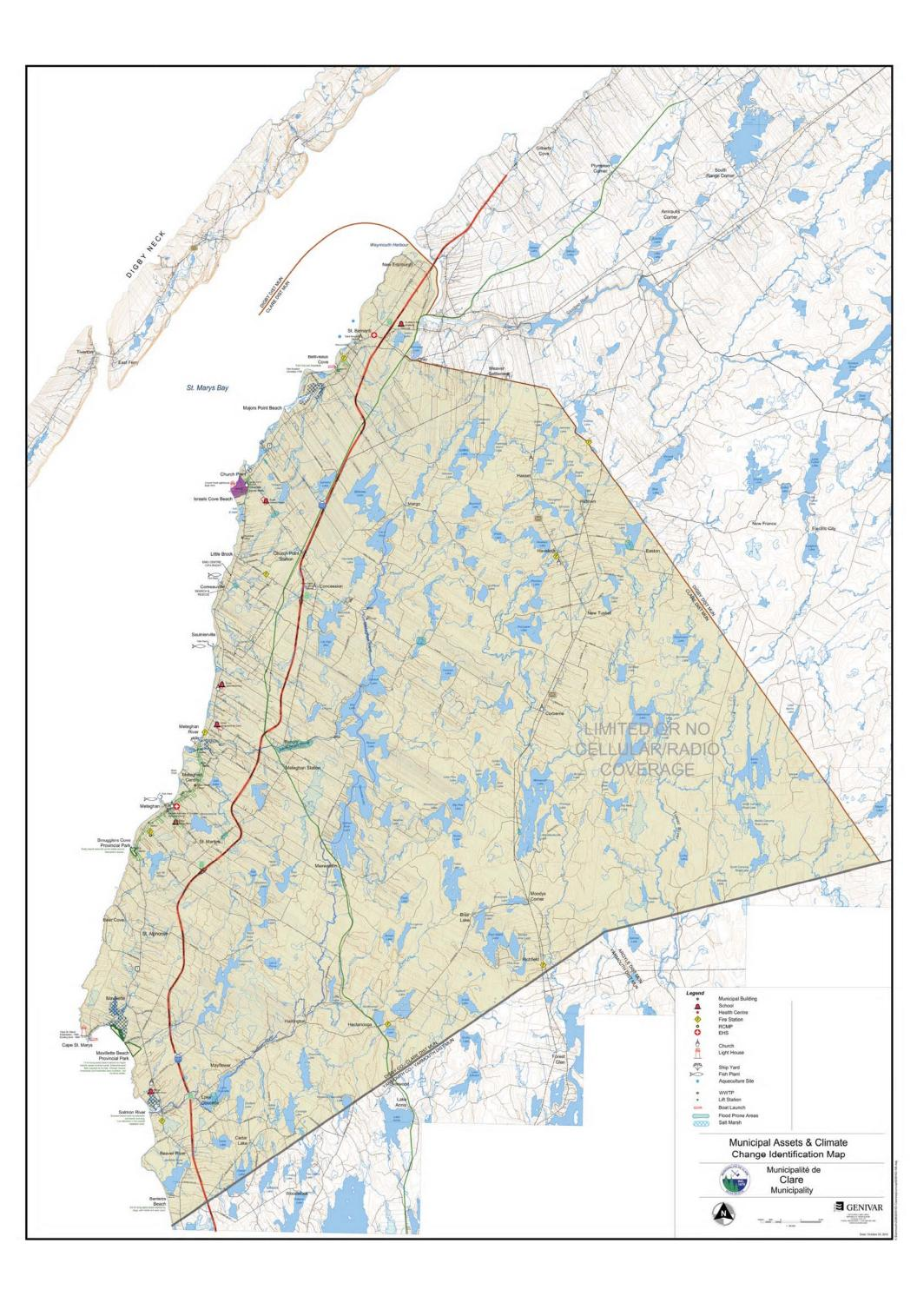
xiii Richards & Daigle, 2011: Scenarios and Guidance for Adaptation to Climate Change and Sea-Level Rise - NS and PEI Municipalities.

xiv Nova Scotia Department of Natural Resources, 2012: Conservations & recovery of Nova Scotia's Species at Risk, Website: http://www.speciesatrisk.ca/municipalities/mun_clare.htm.



APPENDIX A

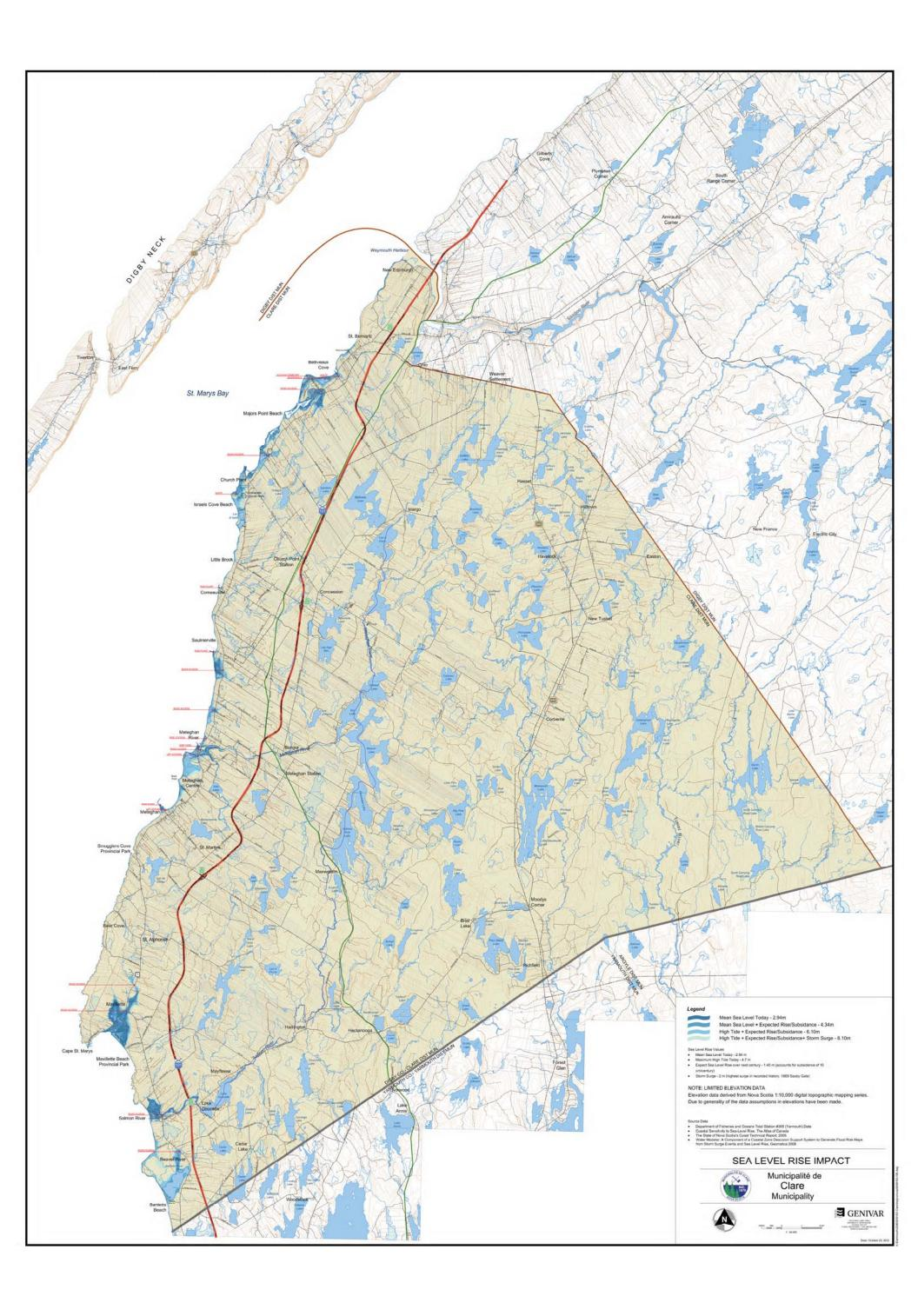
MUNICIPAL ASSETS & CLIMATE CHANGE INDENTIFICATION MAP





APPENDIX B

SEA LEVEL RISE IMPACT MAP





APPENDIX C

SERVICE NOVA SCOTIA & MUNICIPAL RELATIONS
RISK ASSESSMENT TABLE

Climate Change Adaptation Plan

Municipal Asset	Sea Ri	Level	Precipi	tation (extremo	e event)	Extrem	ie Wind	Floo	ding		Tempe	erature		Ero	sion	Earth	quake	Total	Risk
			Sn	ow	R	ain					Hi	gh	Lo	ow						
Water System																				
Water System			ı						1				1		ı		1			
Water Source (Wells, Surface Water, Other)	Н	3	М	2	М	2	L	1	М	2	L	1	L	1	М	2	N	0	14	M
Water Treatment Plant	N	0	N	0	N	0	N	0	N	0	N	0	N	0	N	0	N	0	0	L
Water Storage Facilities	N	0	N	0	N	0	N	0	N	0	N	0	N	0	N	0	N	0	0	L
Water Pumping Facilities	N	0	N	0	N	0	N	0	N	0	N	0	N	0	N	0	N	0	0	L
Water Distribution System	N	0	N	0	N	0	N	0	N	0	N	0	N	0	N	0	N	0	0	L
Individual Water Service Lines	N	0	N	0	N	0	N	0	N	0	N	0	N	0	N	0	N	0	0	L
Total	\$	3		2		2		1		2		1		1		2)	14	
Sanitary Sewer System																				
Wastewater Treatment Plant	Н	3	М	2	М	2	L	1	М	2	L	1	L	1	М	2	N	0	14	M
Buildings	Н	3	М	2	М	2	L	1	М	2	L	1	L	1	М	2	N	0	14	М
Wastewater Gravity Sewer	Н	3	М	2	М	2	N	0	М	2	L	1	L	1	М	2	N	0	13	М
Wastewater Pressure Sewer (Forcemain)	Н	3	М	2	Μ	2	N	0	М	2	L	1	L	1	М	2	N	0	13	М
Pumping Stations	Н	3	М	2	М	2	L	1	М	2	L	1	L	1	М	2	N	0	14	М
Total	1	5	1	0	1	LO		3	1	0		5		5	1	10)	68	
Storm Sewer System																				
Catchbasins	N	0	N	0	N	0	N	0	N	0	N	0	N	0	N	0	N	0	0	L
Manholes	N	0	N	0	N	0	N	0	N	0	N	0	N	0	N	0	N	0	0	L
Pipes	N	0	N	0	N	0	N	0	N	0	N	0	N	0	N	0	N	0	0	L
Total	()	(כ		0	-	0	(ס	()		0		0)	0	
Municipal Buildings																				
Buildings	М	2	М	2	М	2	М	2	М	2	М	2	М	2	М	2	N	0	16	М
Total	2	2	2	2		2		2		2	2	2		2		2)	16	

Municipal Asset		a Level ise	Precipi	tation (extreme	e event)	Extrem	ne Wind	Floo	oding		Tempe	erature		Ero	sion	Earth	quake	Total	Risk
			Sn	ow	R	ain					Hi	gh	Lo	w						
Landfills/Solid Waste Facilities					•		1				1		•						1	
Flooding	N	0	N	0	N	0	N	0	N	0	N	0	N	0	N	0	N	0	0	L
Access Road	N	0	N	0	N	0	N	0	N	0	N	0	N	0	N	0	N	0	0	L
Leachate Collection	N	0	N	0	N	0	N	0	N	0	N	0	N	0	N	0	N	0	0	L
Leachate Treatment	N	0	N	0	N	0	N	0	N	0	N	0	N	0	N	0	N	0	0	L
Buildings	N	0	N	0	N	0	N	0	N	0	N	0	N	0	N	0	N	0	0	L
Total		0	(0		0		0		0	()	-	0	(0		0	0	
Dams																				
Flooding	N	0	N	0	N	0	N	0	Ν	0	N	0	N	0	N	0	N	0	0	L
Control Gates	N	0	N	0	N	0	N	0	N	0	N	0	N	0	N	0	N	0	0	L
Access Road	N	0	N	0	N	0	N	0	N	0	N	0	N	0	N	0	N	0	0	L
Fish Passage	N	0	N	0	N	0	N	0	Ν	0	N	0	N	0	Ν	0	N	0	0	L
Total		0		0		0		0		0		ו		0	Ĭ	0		0	0	
Roads																				
Bridges	М	2	L	1	L	1	L	1	L	1	М	2	М	2	М	2	N	0	12	М
Traffic Signals	М	2	L	1	L	1	L	1	L	1	L	1	L	1	L	1	N	0	9	L
Street Lighting	М	2	L	1	L	1	L	1	L	1	L	1	L	1	L	1	N	0	9	L
Signs	М	2	L	1	L	1	L	1	L	1	L	1	L	1	L	1	N	0	9	L
Culverts	L	1	L	1	L	1	N	0	L	1	L	1	L	1	L	1	N	0	7	L
Sidewalks	L	1	L	1	L	1	N	0	L	1	L	1	L	1	М	2	N	0	8	L
Local Roads	М	2	L	1	L	1	N	0	М	2	L	1	М	2	М	2	N	0	11	М
Collectors	М	2	L	1	L	1	N	0	М	2	L	1	М	2	М	2	N	0	11	М
Total	1	L 4	:	8		8		4	1	10	9)	1	1	1	2		0	76	

^{*}Please note all of the drop boxes must be filled in for each of the asset classes

Risk Assessment Adaptation Measures - Water System

Water System	Water Source (Wells, Surface Water, Other)	Water Treatment Plant	Water Storage Facilities	Water Pumping Facilities	Water Distribution System	Individual Water Service Lines
Sea Level Rise	х					
Extreme Snow						
Extreme Rain						
Extreme Wind						
Flooding						
High Temp						
Low Temp						
Erosion						
Earthquake						
	Saltwater intrusion into private wells					
Impacts	Loss of potable drinking water					
impacts						
	Prepare LiDAR mapping for accurate sea level data					
Possible Adaptation Measures	Introduce coastal setbacks for private water systems					

Risk Assessment Adaptation Measures - Sanitary Sewer System

Sanitary Sewer System	Wastewater Treatment Plant	Buildings	Wastewater Gravity Sewer	Wastewater Pressure Sewer (Forcemain)	Pumping Stations
Sea Level Rise	x	x	х	x	х
Extreme Snow					
Extreme Rain					
Extreme Wind					
Flooding					
High Temp					
Low Temp					
Erosion					
Earthquake					
	Destruction and/or damage to infrastructure	Destruction and/or damage to infrastructure	Destruction and/or damage to infrastructure		Destruction and/or damage to infrastructure
Possible Adaptation Measures	Locate future expansions outside of impact areas	Locate future expansions outside of impact areas	Introduce quarterly I/I flow monitoring studies	monitoring studies	Locate future expansions outside of impact areas Introduce quarterly I/I flow monitoring studies
ivieasures					

Risk Assessment Adaptation Measures - Storm Sewer System

Storm Sewer System	Catchbasins	Manholes	Pipes
Sea Level Rise			
Extreme Snow			
Extreme Rain			
Extreme Wind			
Flooding			
High Temp			
Low Temp			
Erosion			
Earthquake			
Impacts			
impacts			
Possible Adaptation			
Measures			

Risk Assessment Adaptation Measures - Municipal Buildings

Municipal Buildings	Buildings
Sea Level Rise	
Extreme Snow	
Extreme Rain	
Extreme Wind	
Flooding	
High Temp	
Low Temp	
Erosion	
Earthquake	
Impacts	
impaces	
Possible Adaptation	
Measures	

Risk Assessment Adaptation Measures - Landfills

Landfills/Solid Waste Facilities	Flooding	Access Road	Leachate Collection	Leachate Treatment	Buildings
Sea Level Rise					
Extreme Snow					
Extreme Rain					
Extreme Wind					
Flooding					
High Temp					
Low Temp					
Erosion					
Earthquake					
Impacts					
impacts					
Possible Adaptation					
Measures					

Risk Assessment Adaptation Measures - Dams

Dams	Flooding	Control Gates	Access Road	Fish Passage
Sea Level Rise				
Extreme Snow				
Extreme Rain				
Extreme Wind				
Flooding				
High Temp				
Low Temp				
Erosion				
Earthquake				
Impacts				
impacts				
Possible Adaptation Measures				

Risk Assessment Adaptation Measures - Roads

Roads	Bridges	Traffic Signals	Street Lighting	Signs	Culverts	Sidewalks
Sea Level Rise						
Extreme Snow						
Extreme Rain						
Extreme Wind						
Flooding						
High Temp						
Low Temp						
Erosion						
Earthquake						
Impacts						
impaces						
Possible Adaptation Measures						

Local Roads	Collectors

